

# Springfield Township TRAILMASTER PLAN

# Neighborhood Greenways and Bicycle Boulevards

Springfield has the opportunity to implement a relatively new model of connectivity, approved by PennDOT, called a Neighborhood Greenway. These facilities, also known as Bicycle Boulevards, are extremely helpful in making connections through lowstress streets where separated trails and bike lanes are infeasible. Every Neighborhood Greenway looks different, but they share many of these common features:

# Pavement Markings & Signage

- "Sharrow" marks
- Wayfinding signage

#### **Traffic Calming**

- Speed Humps
- Raised Crosswalks
- Raised Intersections
- Curb Extensions and Medians

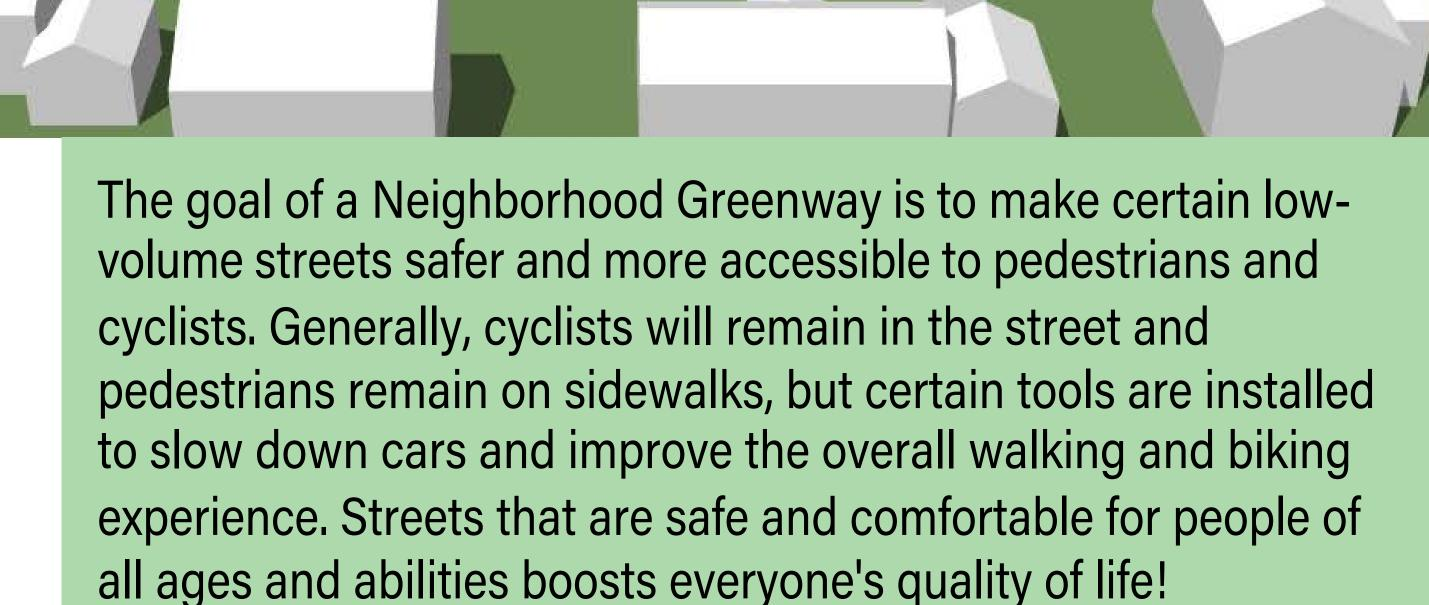
# Enhanced Crossings use signals, signing, and road geometry to

and road geometry to increase safety at major intersections.

Partial Closures and other volume management tools limit the number of cars traveling on the bicycle boulevard.

Curb Extensions
shorten pedestrian
crossing distance.







#### **Traffic Diversion**

Partial Closures

#### **Intersection Treatments**

- Enhanced and Signalized Crossings
- Traffic Circles
- Curb Extensions

# Signage



Signage identifies routes and destinations, while alerting cars to the increased presence of cyclists and pedestrians

## Intersections




Traffic circle

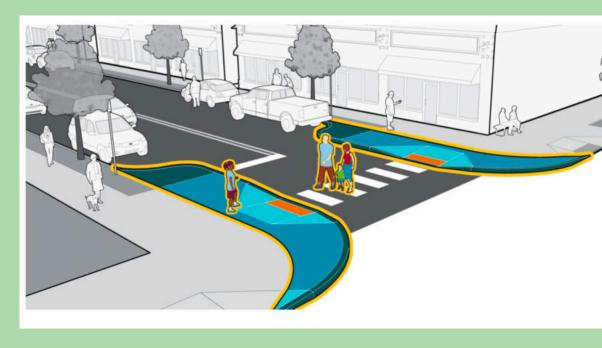


Raised crosswalk

## Traffic Calming



Speed humps



Curb bumpouts

### Traffic Diversion



Different types of traffic diverters can strategically reduce car traffic along desired routes while still permitting bicycle traffic.

